
# National Institute of Polar Research Inter-University Research Institute Corporation Research Organization of Information and Systems 2019–2020



## CONTENTS

Foreword —
What we do
About ROIS —
National Institute of Polar Research Organization Chart —
Research Groups
Research Projects
Center for Antarctic programs ————————————————————————————————————
Arctic Environment Research Center ————————————————————————————————————
Arctic Challenge for Sustainability (ArCS)
Collaborative Research
Research Support
Polar Science Museum, National Institute of Polar Research
Graduate Education
Organization ————————————————————————————————————
Institute Data
Research Staff
Partnership Agreements ————————————————————————————————————
NIPR in numbers
History —



### **FOREWORD**

Sixty years have passed since Japan commenced Antarctic research by the First Japanese Antarctic Research Expedition (JARE). On the other hand, it will soon be 30 years since Japan established an Arctic research station in Svalbard, Norway. Recent research into Earth's environmental changes and global warming has progressed. Japan's research of the Antarctic and Arctic regions is now more relevant than before. Therefore Japan should continue with its observation and research of the Antarctic and Arctic regions. Founded in 1973, National Institute of Polar Research(NIPR) is an inter-university research institute that conducts comprehensive scientific research and observations in the polar regions. As one of the four institutes constituting the Research Organization of Information and Systems (ROIS), NIPR's continuous contributions benefit research universities across the country. However, since our research targets global issues, with an emphasis on the polar regions, international cooperation is a key component to fulfilling our mission.

Currently, NIPR conducts observations and research with other countries under the frameworks of various academic organizations such as the Scientific Committee on Antarctic Research (SCAR), the International Arctic Science Committee (IASC), and the Scientific Committee on Solar-Terrestrial Physics (SCOSTEP) under the International Science Council (ICSU), thereby helping to hone the cutting edge of the world's pursuit of science.

The recent rapid decrease of the Arctic sea ice cover is not only affecting the global environment, it is also affecting the Earth's ecosystems along with the economic and political activities in countries surrounding the Arctic region, including Japan. Looking southward at the Antarctic continent, with tenfold the ice content than the Arctic region, has also begun to display signs of change. Should the region's ice sheets begin to melt, the resulting sea-level rise could exceed tens of meters, and would severely affect human living environments. Thus, the comprehensive monitoring of both polar regions is an urgent matter for all mankind around the globe.

Furthermore, investigations into paleo-climates such as the glacial-interglacial cycle, with periods of tens of thousands of years, and eras with exceedingly high carbon dioxide (CO<sub>2</sub>) levels, can be expected to provide very useful information for predicting the Earth's future environmental conditions. Therefore, it is of great import to study oceanic, ice-sheet, terrain, geological, and atmospheric variations in the Arctic and Antarctic regions from multiple aspects.

At the same time, it is also important to note that the Arctic and the Antarctic regions provide windows into both geo-space and deep space. For example, since the high energy particles emitted by solar flares from the sun precipitate along the magnetic fields into the polar regions, polar regions provide the best locations for observing the effects of solar flares on our lives and society. In addition, the extremely low temperatures and the low humidity of those regions allow us to observe space using various electromagnetic spectra such as infrared and radio wave spectra.

Owing to of recent technological developments, our observations and analysis have advanced significantly. These technological advancements have resulted in an increase of data collected from polar regions. Fortunately, NIPR belongs to ROIS, which unconditionally promotes and supports data science. In 2017, the Polar Environment Data Science Center (PEDSC) was established under the Joint-Support-Center for Data Science Research of ROIS. Together with PEDSC, NIPR promotes collaborative research efforts using observational and sample data from the polar regions. We are also engaged in carrying out the IX term JARE (2016-22) mission, with a special emphasis on 'Variations of global systems revealed by Antarctic observations', and executing the Arctic region research project, entitled 'Arctic Challenge for Sustainability (ArCS) (2015-2020)'.

Through these and various other efforts, we believe NIPR has a special role to play as the only institute in Japan that comprehensively pursues observations and research efforts in both the Antarctic and Arctic regions.

We appreciate your continuous support for all NIPR research activities.



### What we do

### As the core center for Japanese scientific research and observation of the polar regions

We engage in comprehensive research via our observation stations in the Arctic and Antarctica. We are also an inter-university research institute that provides researchers throughout Japan with infrastructure support for Arctic and Antarctic observations while simultaneously working diligently to promote polar science by soliciting collaboration research projects publicly as well as providing samples, materials, and information.

### As the core institution in Japan's Antarctic observations

We plan and implement Japan's Antarctic observation projects. Our ninth six-year plan, which marks the 58th Antarctic Observation is entitled "Exploring Geosystem Changes from the Polar Regions" and details our various research observations. In addition to maintaining and operating the facilities at our Antarctic observation stations, our tasks include organizing the Japanese Antarctic Research Expedition Team, conducting various training evolutions, procuring goods and supplies necessary for observation projects (together with the development of appropriate delivery plans), as well as managing and storing the samples and materials obtained via our projects.

### As the core institution in observation of the Arctic region

We conduct Arctic observations that cover observations of, but not limited to; the atmosphere, ice sheets, the ecosystem, the upper atmosphere, the aurora and the Earth's magnetic field. These observations are conducted from ground-based observation stations in Svalbard, Greenland, northern Scandinavia, Iceland to name a few. We also conduct observations of the oceanic ecosystem and the atmosphere in the Arctic Ocean and its peripheral seas. Additionally, we are one of the representative institutions implementing the Arctic Challenge for Sustainability (ArCS) Project, which is a subsidiary project funded by the Ministry of Education, Culture, Sports, Science and Technology (MEXT) which kicked off in FY2015.

#### As an educational institution to foster researchers

As part of efforts to foster researchers with a broad, global perspective and a sense of originality, we offer a five-year doctoral program for graduate students of the Department of Polar Science at the School of Multidisciplinary Sciences of SOKENDAI( the Graduate University for Advanced Studies).



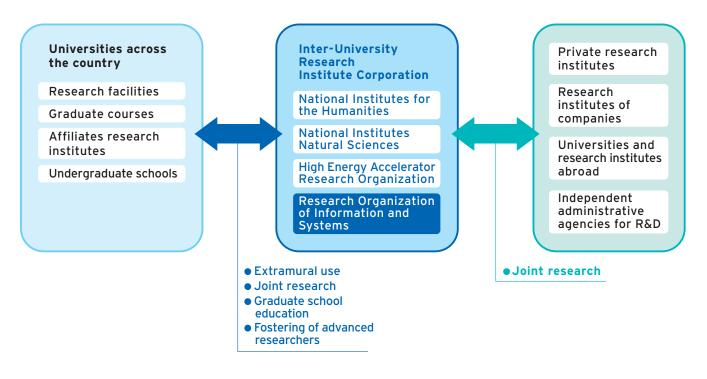
### About ROIS

### What are the Inter-University Research Institutes?

Inter-University Research Institutes are unique research organizations in Japan that seek to promote joint research across disciplines among universities. The institutes offer large-scale and cutting-edge facilities; large volumes of academic data; and valuable materials free of charge to researchers across Japan and member universities across different disciplines. A single university would find it difficult to generate and maintain the aforementioned data, materials and facilities.

Close collaboration amongst universities is essential. As stated above, Inter-University Research Institutes have been established as research bodies to pursue world-class studies that address areas outside the scope of any single university. Their fundamental characteristic is to offer the infrastructure needed to facilitate university-led research, and they have provided significant contributions to the academic world. Inter-University Research Institutes are likely to grow in importance in the years ahead by supporting education and research at universities, and in advancing the academic research that is principally conducted by universities. The above will be possible through Inter-University Research Institutes cutting-edge research, joint use and joint research and graduate education programs.

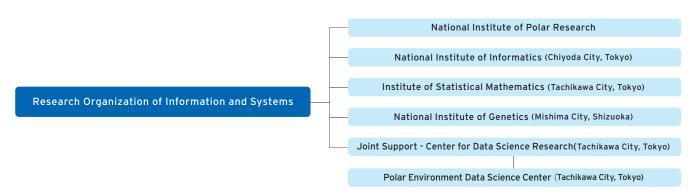
### As "centers of excellence" in Japan



### **About Research Organization of Information and Systems**

Conducting research that crosses the borders of traditional disciplines is becoming essential to solve important issues in the fields of life, environmental and information sciences that greatly impact our lives in the 21st century.

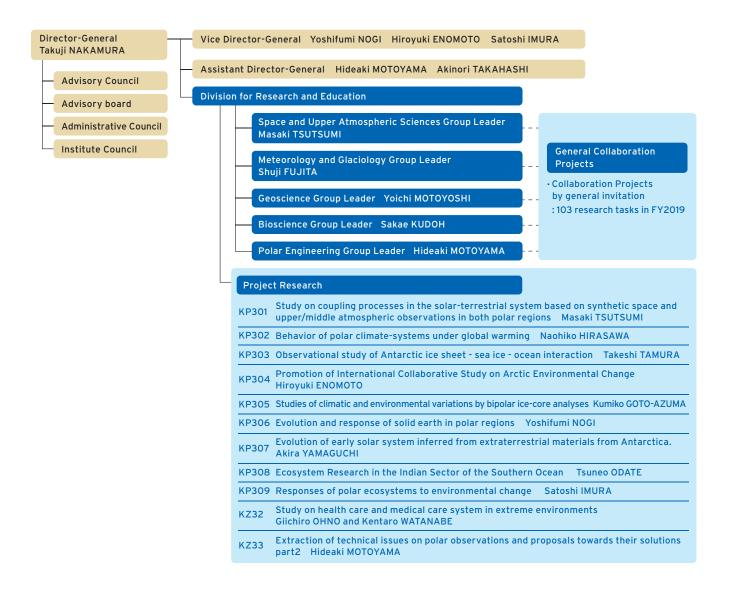
The Research Organization of Information and Systems (ROIS) is a parent organization of four national institutes.



Our mission is to fold:

- 1. Promote integrated, cutting-edge research that goes beyond the barriers of these institutions.
- 2. Facilitate the research activities of these institutions.

### National Institute of Polar Research Organization Chart







Syowa Station in Antarctic



Ny-Ålesund Research Station in Arctic

### **Collaboration Projects**

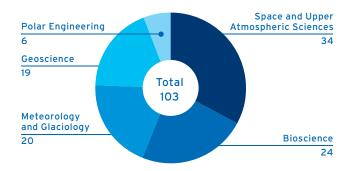
### Research projects

These projects are led by NIPR faculty in cooperation with universities and research institutions to promote polar science in a focused and planned manner. Approximately 250 researchers from NIPR and other organizations are involved in projects which cover 11 research subjects.

### **General Collaboration Projects**

Collaborative projects are initiated through an open call for applications. Led by NIPR researchers these projects are the foundation of the Institute's research. The Research Groups within NIPR correspond to the fields of general Collaboration Projects. In FY 2019, approximately 250 outside researchers will participate in 103 research tasks.

#### General Collaboration Projects tasks by field



### Collaboration Projects based on agreements

In an effort to advance research and education and cultivate human resources, NIPR has concluded agreements with several research institutes in Japan. NIPR conducts Collaboration Projects with these partners to ensure close and effective execution and the mutual exploitation of R&D capabilities and resources.

### **Symposia**

NIPR began hosting the interdisciplinary Symposium on Polar Science in 2010 in an effort to communicate polar science research results worldwide. This symposium is held concurrently with the annual symposia on Antarctic Meteorites, Space and Upper Atmospheric Sciences, Polar Meteorology and Glaciology, Polar Geosciences and Polar Biology to discuss the situation surrounding the latest research and field activities in these disciplines. NIPR also hosts the Symposium on Antarctic Facilities, where proposals concerning Antarctic research base operations are issued and discussed (topics include natural energy, the environment, information and communications, inland bases, transportation etc.).

### **Research Workshops**

As part of its efforts to promote polar science research, NIPR holds research workshops to examine research policies, methodologies and results. In FY 2019, the Institute plans to issue a public call for research on Thirty-three topics and hold workshops for each.

### **Space and Upper Atmospheric Sciences Group**

## Links between space and the Earth elucidated with remote-sensing techniques



Leader Masaki TSUTSUMI

The target of the Space and Upper Atmospheric Sciences Group ranges from the stratosphere (above 10 km) to the interplanetary space of the solar system.

## Study of aurora and links between solar wind, magnetosphere, and ionosphere

Visual auroras are natural optical phenomena excited by the electrons and protons precipitating from space near the Earth (geospace) into the polar atmosphere along the geomagnetic field lines. Auroral phenomena reflect the geospace environment, which changes dynamically due to the interaction between the solar wind, the magnetosphere and the ionosphere.

We have been developing ground-based network observations in the Antarctic and Arctic regions with radars, magnetometers, and auroral imagers to study the solar wind-magnetosphere-ionosphere coupling processes and the mechanisms of various aurora-related phenomena.

### Study on middle and upper atmosphere


The transient region between the middle (10-90 km) and the upper (90 km -) atmosphere is a boundary region between space and the Earth. The upper atmosphere is partially ionized and acts as plasma particles; whereas conditions in the middle atmosphere are more neutral



Auroral optical observation instruments at Syowa Station.

and fluid-like. In contrast to auroras in the upper atmosphere, prominent phenomena in the polar middle atmosphere are the ozone hole, polar stratospheric clouds (PSC) and polar mesospheric clouds (PMC). In order to precisely observe the polar middle and upper atmosphere, we are carrying out various ground-based measurements in the Arctic and the Antarctic regions to capture the meteorological disturbance from below, electromagnetic impacts from above, and global meridional circulations and teleconnections of the atmosphere.





# We study the climate and environmental system of the Earth from the polar regions



Leader Shuji FUJITA

### Climate change in the polar regions: past, present and future

Most of the fresh water on Earth exists in the polar regions in the form of snow and ice which mark these regions as vital to the global water cycle and sea level changes. The sea ice area undergoes considerable seasonal fluctuations, and sea ice contributes to the exchange of heat and energy between the atmosphere and the ocean.

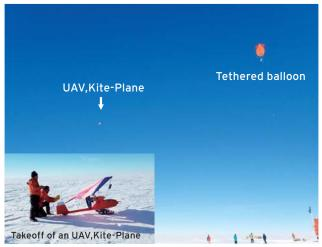
The Meteorology and Glaciology Group conducts research on topics from the fields of atmospheric science, meteorology, glaciology, sea ice, oceanography, and paleoclimatology; in particular, the group studies the atmosphere (i.e., the troposphere and stratosphere), cryosphere, and oceans in the polar regions. What phenomena are taking place now? How did the global climate and environment appear in the past? In Antarctica, in particular, the influence of human activity is extremely low; therefore, changes in the Earth's systems can be studied from this remote area. Research is conducted mainly through field observation and remote sensing. Researchers study change mechanisms of the Earth's system from sites located in these remote areas to



Multi-year ice observation near Syowa Station



ice core drilling at the Antarctic ice sheet



Atmospheric observation above the Antarctic ice sheet with unmanned aerial vehicle (UAV) and tethered balloon

predict the future.

Research for clarifying phenomena and mechanisms of the atmosphere in polar regions collects data on the following: atmosphere and aerosols; trace gases; geochemical and water circulation; radiation property of aerosols; the influence of aerosols on climate; radiation budget; greenhouse gases, including carbon dioxide and methane in the polar regions; and surface and aerological observations.

Study of the polar cryosphere focuses on paleoenviron-mental study based on ice cores from ice sheets and glaciers. For example, two deep ice cores at Dome Fuji, Antarctica, provided in-depth information on global environment change over the past 720,000 years. Studies of ice cores from the Greenland ice sheet, located in the northern hemisphere are also important to our understanding of the global climate and environmental change mechanisms. In addition, studies of ice sheet dynamics and surface mass balance and depositional mechanisms along with interdisciplinary observations of the Arctic and Antarctic cryosphere aid in our understanding.

Study of polar oceans focuses on the formation mechanism of polynyas and Antarctic Bottom Water; sea ice growth and melt processes; the influence of sea ice on ocean structure and circulation; sea ice and climate change; the influence of fast ice and ice shelves on ocean; carbon dioxide exchange between atmosphere and ocean in the polar regions; and ocean acidification.

# Study of the evolution of the Earth for 4.6 billion years



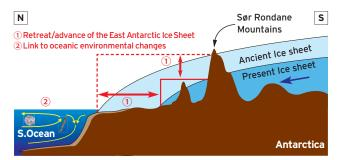
Leader Yoichi MOTOYOSHI

## From advanced study of geology, geomorphology and solid earth geophysics

The Antarctic Continent, which is mostly covered by the Antarctic ice sheet, is comprised of a substratum that formed over a period of 4 billion years and which holds records of the retreat and advance of the ice sheet. The face of this rock is exposed on the outer edges of the ice sheet. The exposed rock and surrounding sea areas contain glacial geomorphology and deposits. The land mass and ice sheet interact with each other, allowing the observation of unique solid earth geophysics phenomena. Traces of the Gondwana supercontinent breakup can be found on the seafloor of the Antarctic Ocean and the Indian Ocean that surround the Antarctic continent. Moreover, meteorites containing clues to the creation of our solar system can be found in the Antarctic ice sheet. These events and phenomena are studied with geology, mineralogy, geomorphology, quaternary research, geodesy and solid earth geophysics to reveal the

history of the universe, changes in the historical evolution of the Earth's crust, and changes in the quaternary environment accompanying the retreat and advancement of the ice sheet, as well as changes in the Earth's crust and sea surface today.



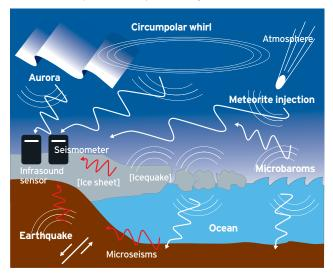


Geomorphological and geological surveys of the Sør Rondane Mountains. Our objectives are to reconstruct a detailed history of the retreat/advancement of the East Antarctic Ice Sheet based on geomorphological and geological surveys, and to understand its response to the Southern Ocean and changes in the global climate.



Geological survey at Botnnuten, East Antarctica

## Inter-disciplinary physical phenomena within the multi-spheres in polar region



Various seismic, infrasonic and hydro-acoustic waves from various surface environmental sources have been detected, indicating time-space variations in polar region.

### **Bioscience Group**

# Study of the present and past to identify future changes in polar ecosystems



Leader Sakae KUDOH

## To progress polar bioscience from three research fields

The fundamental task of our group is to establish how organisms have adapted and survived in the estremely harsh environments of the polar regions. It also studies the sensitive response mechanisms of marine and terrestrial communities to global environmental changes. Its studies extend to the production process in polar oceans, behavior of marine predators, and polar terrestrial biology and limnology.

1

#### Biological oceanography

Research focuses on the mechanisms of marine ecosystem variability in association with environmental changes in the seasonal ice zone of the Antarctic Ocean. In the particular focus on plankton variability of the Indian Sector, we have been conducting corroborative research on analysis of long-term monitoring data with Australian scientists.



Plankton sampling in the pack ice

2

#### Marine predator ecology

Research focus on the behaviour and ecology of polar marine predators, including seabirds, marine mammals, and fishes. Small data loggers and video cameras that can be attached to animals have been developed, an approach called biologging. Using these state-of-the-art instruments, we obtain detailed information about at-sea behaviour and ecology that is critical to assessing the effects of environmental changes on the animals.



An Adélie penguin with biologging device attached

3

#### Terrestrial and freshwater biology

Antarctic and Arctic terrestrial and lacustrine environments are severe for organisms due to cold temperature, aridity, and strong UV, etc. Research focuses on the origins and the diversity of the biota, the mechanisms of establishment by eco-physiologically adapting, paleo-environmental reconstruction, and response mechanisms in the polar terrestrial ecosystem including lakes to global environmental change.



Ecological survey by scuba diving in an Antarctic lake

### **Polar Engineering Group**

# Follow-up of supporting technology for polar science observation

Leader Hideaki MOTOYAMA

### **Function of Polar Engineering Group**

Our group addresses technical challenges associated with scientific observation and logistic activities. As one could imagine, there are a multitude of technical challenges to overcome when conducting research in the polar region. For example, it is very important to use limited fuel, food and material effectively because the means of transportation is hampered in the polar zone. We must also reduce our impact on the local environment.

## Study of logistical problems for future inland operations

To carry out inland operations in the Antarctic, we need to solve several logistical issues, such as transporting large quantities of goods, ensuring safe transport routes, minimizing the physical vibration in transportation of precision equipment, and building and construction on the ice sheet. To address these issues, information collection and test development through the introduction of new policies and technology are essential along with taking advantage of accumulated data and experience.

### Investigation for on-site energy production

The fuel consumption at Syowa Station increases yearly due to expansion of the station and scientific observations conducted at the station. As there is a limit on the amount of fuel transportable by ship, it is vital to maintain an ever shrinking fuel reserve at the station. In order to improve this situation, we are working to increase production of renewable energy, such as wind and solar power to reduce our dependency on fossil fuels. As part of the study, investigations like effective array and surface deterioration of PV panels are carried out.



Solar panels for room heating installed on the wall of a building at Syowa Station

## Study on interconnected power systems between diesel and renewable energy

Power generated via wind turbines and PV are dependent on wind speed and insolation condition. Since wind speed and insolation conditions fluctuate, technologies of interconnected power systems between diesel and renewable energy are of great interest, and we are exploring solutions suitable for polar regions.

## Study on storage and utilization system of surplus power

Currently, surplus power generated through renewable energy systems is often lost. To combat this loss, we are collaborating with university researchers and private companies to develop effective and efficient storage systems. The use of organic hydride is one such method of storing hydrogen and is an appropriate technology for polar regions because the substance is stored as an antifreeze liquid. Heat storage technologies of sustainable energy are close to practical use.

### Study on making water

Drinking water at the Syowa Station is sourced from local snowmelt. This method of creating drinking water requires an enormous amount of energy. A less energy hungry system is available: the reverse osmosis membrane method. By utilizing sea water near Syowa Station, energy consumption decreases and the need to cast snow blocks into water tanks is no longer required. Prior to deploying the reverse osmosis method, studies on temperature control of water pipelines and sea water pumping are required. Research in this is currently being conducted.

### Development of unmanned observation system

Unmanned operations reduce CO2 emissions and have reduced energy requirements in comparison with manned operation. As previously stated, we strive to reduce our carbon footprint and energy requirements. To that end, we have developed a high reliability robot observation system based on satellite systems. Next, we will introduce the use of unmanned aerial vehicles and small energy generator systems.

Study on coupling processes in the solar-terrestrial system based on synthetic Research Project KP301 space and upper/middle atmospheric observations in both polar regions

## Understanding the linkage among the Sun, geospace and Earth's atmosphere

Principal Investigator Masaki TSUTSUMI



## Clarifying the mechanism of the solar-terrestrial system variation from both polar regions.

This project aims to clarify the coupling processes among the Sun, geospace and Earth's atmosphere in polar regions. To achieve this objectives, we are strengthening national and international collaborative studies with facilities in both polar regions. -Antarctic atmospheric radar (PANSY) at Syowa Station; -European Incoherent Scatter (EISCAT) radars in northern Scandinavia and Svalbard; -SuperDARN HF radar network, and -Ground-based networks of optical imagers and magnetometers. We are also developing new observation systems such as optical imagers, lidars, and the next-generation geospace/atmospheric radar called 'EISCAT\_3D'. Based on these ground-based remote-sensing together with satellite observations and theoretical/ simulation studies, we will pursue quantitative understanding and future prediction of the coupling processes among the Sun, geospace and Earth's atmosphere.





Earth's atmosphere and geospace studied in this project, with a picture of the EISCAT Svalbard Radar

### Behavior of polar climate systems under global warming

Research Project KP302

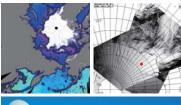
## Detecting climatic changes in the polar regions and specifying the mechanisms





## Diagnose the current climatic states of the polar regions to obtain a better future trajectory

The rapid decrease in sea ice and the retreat of the Greenland ice sheet are progressing in the Arctic region, and the West Antarctic warming proceeds at a higher pace than the global average. Concerning East Antarctica, though warming has not been clearly detected, large amounts of snowfall and warming events, which may relate to global warming, were observed in the last decade. This study diagnoses the current climatic states of the polar regions based on synoptic-scale atmospheric systems, meteorological and glaciological surface processes, precipitation and moisture circulation, and radiative processes, involving aerosols, clouds and greenhouse gases, and then offers a view of the future trajectory of the polar climate. To achieve the goal of this study, in situ observation such as comprehensive radiosonde campaigns and long-term employment of automatic weather stations in a wide range of areas are planned in combination with numerical modeling, satellite data analyses, and laboratory experiments.





Comprehensive in-situ observation to study the current climatic states of the polar regions. Upper left photo: ©NIPR/JAXA

## Research of Ocean-ice BOundary InTeraction and Change around Antarctica (ROBOTICA)

Principal Investigator Takeshi TAMURA



### For a better understanding of the Antarctic climate system

Antarctica and the surrounding Southern Ocean are changing. Acceleration of ice mass loss and warming of the coastal ocean in West Antarctica are problems that substantially affect the global climate system. In East Antarctica, which has been considered stable and has attracted relatively less attention, regional characteristics of interactions among climate subsystems have been recently revealed, and evidence of variations on different time scales from decades to millennia has been accumulating. Despite the growing awareness on the importance of ice-ocean interaction and long-term variabilities off the East Antarctic Coast, quantitative descriptions and understanding of the mechanisms are still insufficient. Given the global impact of the coastal variability through bottom water export, investigations of the mechanisms and variabilities in East Antarctica are indispensable.



Ocean under the ice: uninvestigated research area

## Promotion of International Collaborative Study on Arctic Environmental Change

Research Project KP304

### New approaches to Arctic Environmental Research



Principal Investigator Hiroyuki ENOMOTO

### Looking at the Arctic problem from various perspectives

The Arctic has been experiencing rapid environmental changes. Monitoring these changes and more precise forecasting of future changes are strongly requested internationally. The Arctic Environment Research Center (AERC) continuously maintains a presence and involvement in international research planning and cooperative efforts. AERC will continue its atmospheric monitoring and meteorological research, and attempt to establish new Arctic research activities through collaborative efforts with different research groups. Activities include: Atmospheric monitoring at Ny-Ålesund which provides new knowledge on long-term trends and also on seasonal variations; Cloud and aerosols observations at Ny-Ålesund which provide useful information on aerosol conditions and changing cloud properties. The Arctic Data archive System (ADS) will validate the synoptic background conditions of weather, sea ice and ocean by visualizing satellite information. AERC hopes to expand its research collaborations through discussion and the continued sharing of data related to air-ocean- sea ice and marine/terrestrial ecosystems. AERC also seeks new research possibilities through discussion and the continued sharing of data related to the troposphere and middle-upper atmosphere.



Cloud observation by all-sky camera at Ny-Ålesund research station.

## Reconstruction of the past climate and environment from Antarctic and Arctic ice cores



Principal Investigator Kumiko GOTO-AZUMA

## Uncovering the mechanisms of climatic and environmental changes

Snow deposited onto ice sheets/ice caps in Antarctica and the Arctic endures summers without melting, and accumulates over countless years. By drilling through ice sheets/ice caps, the past snow and atmosphere preserved within the ice cores can be retrieved. To reconstruct climatic and environmental changes that have happened during the past decades to hundreds of thousand years, we plan to analyze the ice cores obtained from different sites, such as Dome Fuji in Antarctica and Greenland in the Arctic. The information retrieved from the ice cores will greatly contribute to improving projections of the future climate and environment. The ice cores will be analyzed with cutting-edge analytical methods developed at the Ice Core Research Center, National Institute of Polar Research. Furthermore, we participate in an international deep ice coring project in Greenland and plan to carry out a new deep ice coring project near Dome Fuji aimed at retrieving the oldest ice core in the world.



Ice-core processing and analyses in Greenland

### Evolution and response of solid earth in polar regions

Research Project KP306

## Investigation of changes in solid earth and surface environment from the polar regions



Principal Investigator Yoshifumi NOGI

## To elucidate changes in solid earth with various time and space scales from the polar regions

Phenomena in solid earth span various timescales, from the present time to several billions of years, and space scales, as the coupling of the surface environment changes, and amalgamation and fragmentation of continents. In the polar regions, a wide range of solid earth phenomena can be observed, such as the present crustal movement controlled by changes in ice sheet mass, and the formation and dispersion of continents. The polar regions are, therefore, ideal areas for understanding the evolution and response of solid earth based on the integrated research of diverse disciplines related to solid earth science and multidisciplinary studies concerning environmental changes to Earth's surface..

This project aims to investigate: (1) the response of solid earth related to environmental changes to Earth's surface ranging from the present to several million years ago, and (2) the evolution of solid earth over a geological timescale, from several million to billion years, based on the scientific research in polar regions.



Geomorphological and geological surveys in the central Dronning maud land to explore changes in solid earth.

## Formation and evolution of planetesimals and planets in the early Solar System



Principal Investigator Akira YAMAGUCHI

### Petrologic and geochemical study of Antarctic meteorites and micrometeorites

Approximately 70% of meteorites have been recovered from Antarctica. Moreover, micrometeorites (tiny meteorites < 1-2 mm) have been found on snow, ice sheets and moraines. Meteorites and micrometeorites are derived from hundreds of asteroids and comets, which are remnants of planetesimals, the building blocks of planets. Small numbers of meteorites originated from the Moon and Mars. Thus, the study of Antarctic meteorites helps us understand the origin of the solar system and the evolutionary history of planets. We perform mineralogical, petrological, geochemical and experimental studies of meteorites and micrometeorites to better understand the history of the Moon and Mars and the early Solar System.



A meteorite on ice

### Ecosystem Research in the Indian Sector of the Southern Ocean

Research Project KP308


### Focusing on how the Indian sector of the Southern Ocean is changing and implications for the global system

Principal Investigator Tsuneo ODATE



### Process study involving cooperation with several survey ships

Monitoring of the Antarctic Ocean is necessary in order to detect signs of change in the global environment and evaluate the effects of the change on the Antarctic marine ecosystem. Because accessing West Antarctica is easier, most systematic approaches aimed at detecting changes in the environment have been taken in that region, especially in the Antarctic Peninsula region. The results of these studies indicate that the climate is changing rapidly and that the amount of winter sea ice has been decreasing around the Antarctic Peninsula region. However, the Japanese Antarctic Research Expedition has routinely conducted oceanographic and biological surveys on the way to and from Syowa Station of East Antarctica during every austral summer since 1972. It also cooperates with survey ships from Japan and other countries, and carries out process studies concerned with environmental change in the Indian sector of the Antarctic Ocean. The aim of this project is to promote analysis of samples and publication of observational data that were acquired from such observations, with a view to clarifying the features of the Indian sector of the Southern Ocean.



Mysteries of east Antarctica


### Ecological processes of organisms in response to the environmental change in polar regions



Principal Investigator Satoshi IMURA

### Intensive field-based research on polar ecosystems

In polar regions, limited numbers of flora and fauna such as mosses, lichens, and tardigrades, live in the harsh terrestrial environment, and some marine animals including seals and penguins breed on land. These simple but unique ecosystems are home to organisms adapted to the extreme environment of the regions with low temperature, desiccation, intense ultraviolet rays, etc. The aim of this project is to understand how the organisms in these regions respond to the changing environment and thus how the ecosystems will be altered. The biodiversity and material cycle in the terrestrial ecosystem, and behavior ecology of marine animals are the principal targets of this project.



Limnological survey on an Antarctic lake

### Study on health care and medical care systems in extreme environments

Research Project KZ32

## Exploring the improvement of medical care in extreme environments of the Antarctic program



Principal Investigator Giichiro OHNO and Satoshi IMURA

### Study on measures and medical care system of Syowa

Expedition personnel conduct field surveys and logistics projects in harsh conditions in Antarctica. They endure large seasonal variations of the daynight rhythm, including polar nights and 10-month long physical isolation from society. It is not uncommon that expedition personnel experience abnormalities in their diurnal rhythm and experience physical and mental disorders and stress under these extreme conditions. Because of the relatively high incidence of dental disease seen during overwintering, medical doctors have initiated attempts to improve the oral hygiene of expedition personnel as a part of health management to prevent dental diseases. On the other hand, the medical care system of Syowa Station is quite poor, with a limited supply of materials delivered once a year, a medical staff comprising only two doctors, and no medevac available from March to November. This study aims at improving the medical care system of Syowa Station that will contribute to better health management of expedition personnel, by examining the current medical care system, and exploring ways to improve the health of expedition personnel.





Collection of house dust at Syowa Station (upper image) and investigation of seasickness aboard Shirase with exhaust CO2 gas measurement. (lower image)

## Resolution of technical issues to support polar observations

Principal Investigator Hideaki MOTOYAMA



### Feedback on research results to the observation sites

To successfully carry out observations in the polar regions, we need to solve a variety of technical issues. We also need to create a safe and efficient environment at the station, which is a platform where expeditionists spend their daily life. In recent years, promoting the introduction of renewable energy and minimizing the use of fossil fuels have also been important. In this project, we set the following themes as the immediate tasks, and are attempting to find solutions by gathering information, developing and testing ideas, and researching ways to provide feedback on the results to the observation sites in polar regions. Themes for the immediate future: 1) proposal of an efficient snow melting method at Syowa Station, 2) research the smart energy system at Syowa Station, 3) development of an effective sewage treatment method at Syowa Station, 4) solving issues regarding transportation, construction, communication, and sharing information for future inland operations. These challenges will be met proactively by polar researchers and engineers thanks to the collaboration with private companies.



20kw wind turbine installed at Syowa Station



## Linking Antarctic observations between Japanese and international communities



Director Yoshifumi NOGI

The Center for Antarctic Programs (CAP) came into being in 2009 by merging the research staff group and the administrative/ technical staff group in order to ensure that operations and all activities of the Japanese Antarctic Research Expedition (JARE) proceed smoothly and efficiently. CAP carries out such tasks as project planning with research communities, maintenance of Antarctic stations, recruitment and nomination of expedition members, preparation of medical examination and training, transportation to Antarctica, and issues of environmental protection.

JARE invites foreign scientists from various countries every year to perform scientific collaboration in Antarctica. Recently, Asian Forum for Polar Science (AFoPS) was established, in which Japan, Korea, China, India, Malaysia and Thailand organize an annual meeting to exchange information among member countries and to encourage other Asian countries' to become involved in polar research. JARE's activities are not limited to planning and community building.

In addition to the sea borne transport by "Shirase", JARE recently installed an air network system DROMLAN to organize chartered flights to Novolazarevskaya Station, and Troll Station from Cape Town, and feeder flights cov-



Dome-Fuji Station

ering other stations and activity areas in Antarctica. DROMLAN is supported by 11 countries working in Dronning Maud Land. In the Southern Ocean, "Shirase" and "Umitaka-maru" of Tokyo University of Marine Science and Technology conduct collaborative observations on marine sciences. Such air and sea operations contribute to expand the activity area of JARE in the Antarctic.

#### Syowa Station

Syowa Station was established in 1957 on January 29 on East Ongul Island, Lützow-Holm Bay by the 1st Japanese Antarctic Research Expedition. At present, it also acts as an observation site for the world meteorological network in addition to various scientific observations. Thirty members spend an entire year conducting observations and maintaining the stations facilities .

### Dome-Fuji Station

Dome-Fuji Station was established in January of 1995 to conduct deep ice-core drilling at the highest dome of Dronning Maud Land, some 1000 km away from Syowa Station. After completing 3035 m deep drilling, the station has been closed temporarily.

### Mizuho Station

Mizuho Station was established in July of 1970 on the Mizuho Plateau, 270 km south-east of Syowa Station. At present, the station is temporarily closed.

#### Asuka Station

Asuka Station was established in March of 1985 in Dronning Maud Land, 670 km southwest of Syowa Station. The station has been closed temporarily at present.





## As a bridge between Japanese and international Arctic research



Director Hiroshi MIYAOKA

The Arctic Environment Research Center (AERC) was established in June of 1990 at NIPR to promote the study of sea ice, oceanography, marine ecology, terrestrial ecology, atmospheric sciences, glaciology, and upper atmospheric sciences. Since April of 2015, AERC has experienced increased involvement in international research planning and efforts. The AERC currently gathers and provides information on Arctic observations and arranges for use of Arctic observations and arranges for use of Arctic observation facilities, as well as secures and enhances facilities for international collaborative observations with major institutes in the Arctic region. We also lead the Arctic Challenge for Sustainability (ArCS) project as a core institute (see right page).

#### Facilities for collaborative observation

The Ny-Ålesund Research Station (Ny-Ålesund NIPR Observatory since 2019), an office space in Norway's University Centre in Svalbard (UNIS) and the International Arctic Research Center (IARC) of the University of Alaska, Fairbanks, along with the facilities of the Greenland Institute of Natural Resources (GINR), the Spasskaya Pad Scientific Forest Station and Ice Base Cape Baranov research station in Russia, Canadian High Arctic Research Station (CHARS) in Canada, and the Czech Arctic Research Infrastructure in Svalbard are open for cooperative research.

### International Collaborations

AERC pursues a wide range of international joint research, such as the Antarctic-Arctic aurora conjugate observation

point in Iceland, the European incoherent scatter (EISCAT) radar project, and the East Greenland Ice Core Project (EGRIP). We also assist in collaborative research using stations maintained by the Centre d'études nordiques (CEN), which is a research centre involving three academic institutions; the Université Laval, the Université du Québec à Rimouski and the Centre Eau, Terre et Environnement of the Institut national de la recherche scientifique.

### Japan Arctic Research Network Center (J-ARC Net)

AERC is working with the Arctic Research Center at Hokkaido University and the Japan Agency for Marine-Earth Science and Technology (JAMSTEC) as partners of the Japan Arctic Research Network Center, J-ARC Net. Established in April of 2016, J-ARC Net seeks to strengthen interdisciplinary studies on the environment and human activity, as well as to discover approaches to solving problems through the collaborative efforts of industry, government, and academia. AERC also provides facilities for researchers.

### Japan Consortium for Arctic Environmental Research (JCAR)

JCAR was established in May of 2011 as a nationwide network for promoting Arctic environmental research. The JCAR office is located in AERC. JCAR coordinates future research plans by means of the 'Long-term Plan for Arctic Environmental Research' (http://www.jcar.org/english/longterm/), the development of research infrastructure, and the promotion of early career development. JCAR also gathers and distributes information on domestic and international activities and research on the changing Arctic environment. JCAR co-organized the Arctic Science Summit Week (ASSW) in April of 2015, and hosted the fifth International Symposium on Arctic Research (ISAR-5) in January of 2018.

Ny-Ålesund NIPR Observatory



## Integrate Arctic Environmental Study with Social and Human Sciences

### New Arctic Science Project of Japan

Worldwide attention on changes in the Arctic is growing. One reason for this is the fact that the Arctic plays a special role in the global climate. Other reasons include the prospect of an Arctic passage and new exploitation of natural resources. Given these circumstances, how do scientists studying the Arctic engage the public and how do they disseminate the information obtained through their research? With these questions in mind, a new Arctic science project "Arctic Challenge for Sustainability (ArCS)" was launched in September of 2015. NIPR, as a core institute, leads the project with JAMSTEC and Hokkaido University. The ArCS project aims to elucidate the changes in the climate and the environment, clarify their effects on society, and provide accurate projections and the environmental assessments for internal and external stakeholders so they can make appropriate decisions on sustainable development of the Arctic region.

### Four Programs of the ArCS

### Program for Overseas Visits by Young Researchers

ArCS supports the development of young researchers by sending them to overseas research organizations promoting Arctic studies. This will advance our expertise on Arctic research through the acquisition of techniques and the co-production of knowledge.

### Dispatch of Experts to Arctic-related Meetings

ArCS dispatches experts in the natural and social sciences to Arctic-related international frameworks and meetings.

#### Establishing Research and Observation Stations

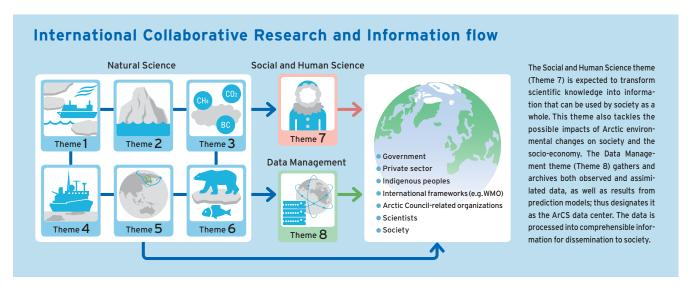
ArCS promotes closer international cooperation through securing research and observation sites for Japanese researchers and students conducting observation or monitoring on a long-term basis.



#### International Collaborative Research

ArCS engages in international collaborative research based on the following eight study themes. The unique feature of this program is that it includes a theme for humanities and social sciences in order to clarify the social and economic impact from changes occurring in the Arctic.

- Theme 1 Predictability study on weather and sea-ice forecasts linked with user engagement
- Theme 2 Variations in the ice sheet, glaciers, ocean, climate and environment in the Greenland region
- •Theme 3 Atmospheric climate forcers in the Arctic
- Theme 4 Observational research on Arctic Ocean environmental changes
- Theme 5 Study on Arctic climate predictability
- Theme 6 Response and biodiversity status of the Arctic ecosystems under environmental change
- Theme 7 People and Community in the Arctic: Possibility of Sustainable Development
- •Theme 8 Arctic Data archive System (ADS)



## Science information infrastructure and network for the polar sciences



Director Masaki OKADA

## Sharing and high-level utilization of the data and information from polar regions

Various observations on a range of research fields are now being carried out in both the Antarctic and Arctic regions. The data obtained by the observations is transferred via a network and stored in digital form. As the observation methods and technologies become more sophisticated and network speed grows faster, the quality and the amount of data continues to increase. The primary task of the Communications and Computing science Center (CCC) in the National Institute of Polar Research (NIPR) is to operate facilities supporting the scientific activities in the polar regions.

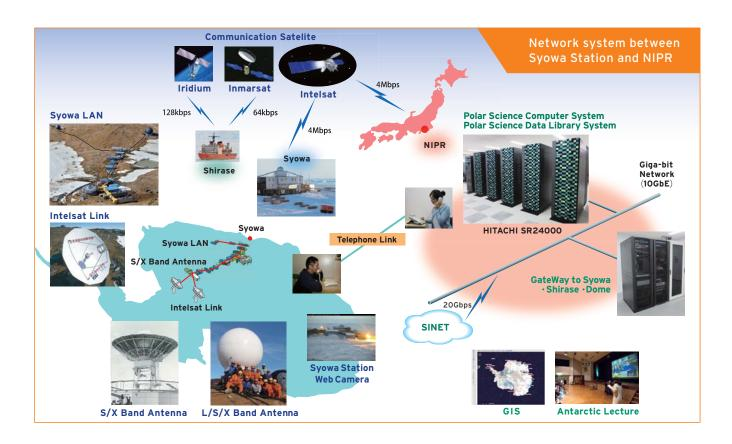
At present, NIPR and Syowa Station in Antarctica have constant internet access via an Intelsat satellite link, and the data from Syowa is directly transferred to NIPR through this high-speed satellite link.

The "Multipurpose Satellite Data Receiving System" at Syowa is operated by CCC, and data from various earth observation satellites is received and transferred to NIPR.

The transferred data from Syowa is archived in the "Polar Science Data Library System (POLARIS)" in NIPR, and transferred to researchers in collaborating universities and institutes via the Science Information Network (SINET). Many of the observation data in the Arctic region is also transferred to NIPR directly via the SINET.

The "Polar Science Computer System" is also operated in CCC to process and analyze observation data and to perform large-scale numerical modeling and simulations for polar sciences.

Other facilities supporting various activities of the Antarctic expedition and NIPR, such as the teleconference system, the telecommunication system between the icebreaker "Shirase" and NIPR, the "Antarctic GIS system", and the database for research and management information, are also operated by CCC.



## Scientific resources from polar regions -Key materials to uncover the global changes and mystery of Earth's evolution



Director Tomokazu HOKADA

#### **Antarctic Meteorite Research Center**

The main task of the Antarctic Meteorite Research Center is curation of Antarctic meteorites recovered since 1969, which includes naming and initial classification of meteorites, allocation to researchers, permanent storage, and overall management of Antarctic meteorites. Annually, the center publishes the classification of meteorites in the Meteorite Newsletter.



The Yamato 790448 meteorite classified into LL3. which is one of the unequilibrated ordinary chondrites.

### **Rock Specimen Archive**

The Rock Specimen Archive has collected and preserved some 20,000 rock and mineral specimens since the first Japanese Antarctic Research Expedition (JARE). The archive stores rocks and minerals not only from Antarctica but also Sri Lanka, India and Africa as part of its international scientif-

ic research. Its collection is important for geological correlations and studies of the earth's crust and mantle materials constituting the Gondwana supercontinent. Specimens are organized according to year and region of collection and are updated in a database.



Ruby crystals (red) found around Syowa Station in Antarctica.

### SHRIMP Laboratory

The SHRIMP laboratory (sensitive high resolution ion microprobe) maintains and operates 2 SHRIMP units for inter-university collaborative research infrastructure used for isotopic analyses and dating of earth and planetary materials.



Sensitive high resolution ion microprobe (SHRIMP) for age dating of minerals.



Results of age dating on zircon. The white circle at the center yields 2778 million years old, and the red circle at the outer rim yields 893 million years, respectively.

### **Biological Specimen Archive**

NIPR collects and manages biological specimens obtained from scientific studies in polar regions. These specimens are provided for research or exhibitions. Approximately 40,000 plant specimens (mainly moss) and 2,500 animal specimens are archived. Searches for archived specimens can be made through the 'Database of Polar Biodiversity' on the NIPR website.









Biological specimen

## Uncovering the history of climate change from ice cores




Director Kumiko GOTO-AZUMA

#### Ice core drilling and analyses

Ice sheets such as the Antarctic ice sheet and the Greenland ice sheet are composed of strata of snow accumulated over as long as hundreds of thousands of years. When we sample such ice by taking ice cores, we use drills designed for ice sampling, and by analyzing the cores, we can get a picture of the past environmental conditions of the Earth when the snow was deposited. Ice core research provides very important data for predicting future climatic changes. The Ice Core Research Center was established in the National Institute of Polar Research to reinforce and promote ice core research comprehensively over the long-term.

NIPR owns and operates cutting-edge ice drilling equipment. NIPR has conducted very deep ice coring twice at Dome Fuji, located on an inland plateau of East Antarctica, and has succeeded in recovering ice cores from depths of up to 3035 m (covering more than 700,000 years). NIPR has also conducted shallow ice core drilling at multiple sites in Antarctica and the Arctic. For these reasons, NIPR is characterized by its distinguished abilities in ice core research and ice core drilling. In addition, NIPR has set up laboratories where we are capable of rapidly producing high-quality ice core data by using a number of advanced analytical instruments. Under the lead of the Ice Core Research Center, we aim to further advance interdisciplinary ice core research domestically and internationally. NIPR will acquire substantial data and publish research papers on ice cores. NIPR also plays an organizing/planning role in future ice coring projects. We expect the Ice Core Research Center to be utilized by many researchers and serve as the center for inter-university research collaborations.



Chemical analysis of ice cores in a clean room.



Pre-processing for ice core analysis in the cold room.



Ice drilling site at Dome Fuji station, Antarctica.

### Guide to cold room facilities

NIPR has modern cold room facilities used for measurements and analyses and for related polar research requiring advanced technology. The cold room facility has nine rooms that serve as low temperature laboratories, six rooms that serve as low temperature storage rooms, and two rooms that serve as room-temperature laboratories. These facilities are available to researchers who require a low temperature environment for their experimental studies. The Ice Core Research Center is in charge of managing these cold room facilities. For a more detailed description of the facilities and information on application/approval procedures for research use, please visit our website.

# Protecting intellectual property rights arising from research results



Head Hiroyuki ENOMOTO

The Intellectual Property Section was established in April of 2008. This section manages Intellectual Property (IP) generated from but not limited to research discoveries research results and collaborative research activities.

The Intellectual Property Section's duties include filing patent and trademark registration applications for claiming and utilizing research results as well as releasing and publicizing intellectual properties and their copyrights.

### Office for Gender Equality

## Promote gender equality together with the ROIS

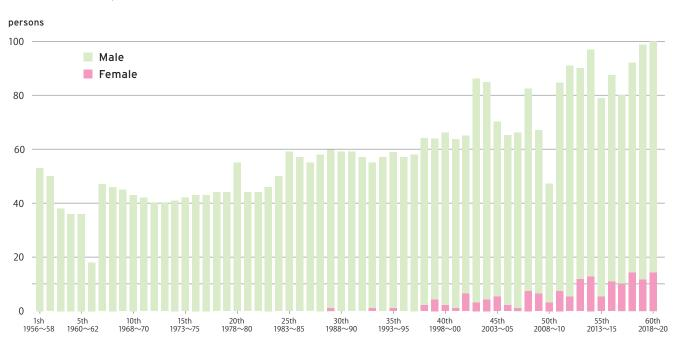


Head Satoshi IMURA

The Research Organization of Information and Systems (ROIS) has recently carried out the "ROIS Program of Female Researcher Progress" in order to support life events and research activity of female researchers, with support provided by "Project of Supporting Activities for

Female Researchers" of MEXT. As part of this project, ROIS and four underlying institutes established the "Office for Gender Equality(OGE)", and promoted various types of support for female researchers as their participation is vital for the future of our country.

### Number of JARE expeditioners



## Our Polar Collection is one of the best collections in the world

Head Sakae KUDOH

NIPR Library has one of the best Polar Collections in the world. Our Polar Collection includes expedition records, essays, and research reports that do not exist in any other library in Japan.

The Library also contains many scholarly books and journals written in several languages (Japanese, English, Russian, to name a few). These collections included in the Polar Collection can be searched via the NIPR Online Public Access Catalog (OPAC).

#### Facilities

The Library is located on the ground floor (first floor) of a six-story building. The floor is composed of four areas and one room: the reading area, book area, bound journal area, current journal area, and rare book room. There are reading tables in each area. Each table is equipped with outlets to power and recharge your digital devices. You can use our networked PCs (for study and research purposes) and our copy machine. For more information, please visit our website: https://www.nipr.ac.jp/library/en/index.html

Collections		Number	Total
Dooks	Japanese	10,429	20 100
Books	Other languages	17,769	28,198
Booklet	Japanese	1,947	2 560
Dookiet	Other languages	1,613	3,560
Bound	Japanese	3,562	27.905
journals	Other languages	24,343	21,905
Digital Data		13,904	13,904
Total			73,567

As of April 1, 2019

Open hours	9:30~17:00(weekday)
Closed day	Saturday,Sunday,national holidays, 29th Dec3rd Jan.
Facilities	Seats 32 / PCs 2 / Copying machine 1 / Free Wi-Fi none
E-mail	library402@nipr.ac.jp



Book shelves in the library

### Publications

The Library publishes two scholarly journals, "Antarctic Record" and "Polar Science". Articles to be accepted cover all fields of polar science. These journals have a strong reputation internationally.

The Library also publishes "Polar Data Journal" and "JARE Data Reports", which are obtained from Arctic and Antarctic observation. Our journals are available for download from the following website:

"Antarctic Record" and "JARE Data Reports":

https://nipr.repo.nii.ac.jp/

"Polar Science":

https://www.sciencedirect.com/journal/polar-science

"Polar Data Journal": https://pdr.repo.nii.ac.jp/

- Antarctic Record (Japanese and English)
- Polar Science (English) (Distributed for a charge)
- Polar Data Journal (English)
- Memoirs of National Institute of Polar Research
- JARE Data Reports
- Antarctic Geological Map Series
- Special Map Series



#### Academic Publications

A variety of publications, including but not limited to academic articles, are issued and edited by NIPR on a wide range of research topics are available.



KYOKUCHIKEN Library' series (Only in Japanese)
(See: https://www.nipr.ac.jp/library/NIPR-library/index.html)

### **Archives Section**


# Documents and records that tell the history of JARE and NIPR

Head Sakae KUDOH



The Archives Section was established in April of 2010 when the National Institute of Polar Research (NIPR) moved to the Tachikawa campus. The materials collected, arranged, and kept in the section's custody publications, photographs, figures, audio materials, films, digital records, instruments, equipment, clothing, and personal items. These records support historical evaluation of institutional activities and help NIPR fulfill its social responsibilities.

Archives Section's website http://polaris.nipr.ac.jp/~archives/



### International Affairs and Research Development Office

# Our goal is to develop international research collaborations and research activity and output



Head Satoshi IMURA

Based on the analysis of domestic and international research activities, this office draw up the plan of the international strategies of administration, develop research collaboration, and intensify the research activity and output.

### To intensify research activity and output

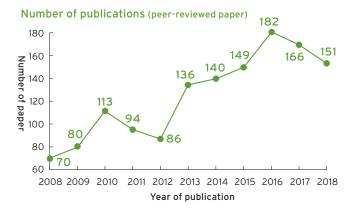
As an Inter-University Research Institute Corporation, the National Institute of Polar Research is required to intensify research activities in a way similar to that of universities. Created in April of 2018, the International Affairs and Research Development Office has research administrators who work in close cooperation with the head office of the Research Organization of Information and Systems (ROIS). This office aims to reinforce research activities as secretariat of the "Research Strategy Meeting" chaired by the Director General. This office works to strengthen both international research cooperation and publicity, build research strategies, and increase the research budget. NIPR's polar observations and related international collaboration will be used to intensify research and foster the next generation of young scientists.

### Project for Promoting the Reinforcement of Research Universities and URAs

From FY 2013, the ROIS has participated in the "Project for Promoting the Reinforcement of Research Universities." The aforementioned project aims to enhance the research capabilities of our country through the reinforcement of its research institutions. This project also supports reform of the research environment and the securing of human resources for research management. The ROIS has employed University Research Administrators (URAs) as research management personnel, and has established a URA station at the head office (Figure).

### Activities of the Research Development Office (RDO)

This office is a team comprising URAs as well as the teaching and administrative staff and expecting to work closely with researchers. The URAs belong to the URA station and work on reinforcing research activities to fulfill the ROIS's 5- and 10-year targets. This office also cooperates with the Center for Antarctic Programs and the Arctic Environment Research Center to bolster international collaboration, and with the Public Relations Section to strengthen academic public relations. With URAs, this office works to connect administrations and researchers.



Support for performance improvement of researchers Acquisition of external funds, publicity of research results.

Strengthening the international cooperation
Cooperation with the Arctic Environment Research Center,
Center for Antarctic Programs.

Strengthening the academic publicity Cooperation with Public Relations Section.

### The goals of the 10th year(2022)

- 1 Establishment of a new research community, by the acceptance of data-centric research across a wide range of academic disciplines.
- 2 30% increase in total number of peer-reviewed papers across the entire organization (Ratio to five years before
- 3 30% increase of inter-university use and collaboration projects, increase in (international) Partnership Agreements.
- 4 20% or more female faculty, 30% or more younger faculty, 12% or more foreign faculty.

## To support the international research collaborations

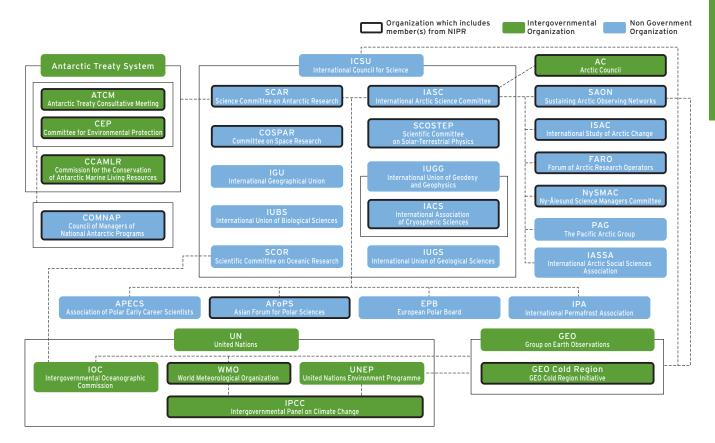
The office deals specifically with international issues relevant to scientific research in polar regions. Any matters relating to (1) international treaties and conferences, (2) cooperative research and scientific agreements with overseas institutions, and (3) international research exchanges are handled by the office with the assistance of the International Affairs Committee in NIPR. Because polar research is conducted overseas, international frameworks are indispensable. The office prepares reports on the Japanese Antarctic Research Expedition that are required by the Antarctic Treaty in collaboration with governmental bodies and relevant scientists. It also

deals with issues and deposits documents relating to CCAMLR as well as various international bodies, such as SCAR, COMNAP, IASC and AFOPS (refer to the figure below for the full names of the acronyms).

Currently, NIPR conducts collaborative projects for polar research and logistics by implementing MOUs with overseas polar research institutes and universities. Today, there is a growing need for international exchange among scientists and activation of research, with greater emphasis placed on the globalization of research institutes. The office offers assistance in these areas by working together with relevant organizations and scientists.



ATCM37(Brasilia, 2014)



# Provide the public with information on polar science and polar research findings



Head Yoichi MOTOYOSHI

The Public Relations Section conducts a wide range of public relations activities and distributes information to the public.

#### Open House

We host an open house once a year welcoming anyone to visit our facility and enjoy exhibitions and interactive programs offered by all research groups in our institute. Visit our Science Café, and get to know our research activities and outcomes along with the various initiatives that are carried out during observations at the Antarctic and Arctic sites. We also provide consultation concerning entry into the Department of Polar Sciences, SOKENDAI.



### Teachers' Antarctic program

School teachers conduct special lectures from Syowa Station to their home schools and local communities via satellite.



### Junior High and High School Polar Science Contest Antarctic and Arctic Junior Forum

The Junior High and High School Polar Science Contest invites research and experimental proposals from junior high and high school students. The most outstanding proposals are carried out by researchers at the appropriate polar site. The results and findings are provided to the students

who submitted the proposal(s).

At the Antarctic and Arctic Junior Forum, students receive and the students present their proposal. The Antarctic team reports their research results live from Antarctic via satellite.

This contest and forum are original and unique collaboration among polar researchers, students and instructors.



Antarctic and Arctic



### Antarctic Class

The Antarctic Class is a live chat session between Syowa Station and elementary, junior high, and high schools from all parts of Japan. The wintering team introduce the surrounding scenery and nature found at Antarctic sites. We host this event approximately fifteen times a year via satellite communication. It is a part of our Public Relations Section mission to familiarize the public with the Antarctic.



Various questions from students rise in this enthusiastic class



Science Café

### "Science Café" & "Become a Polar Scientist!"

The Science Café is a lecture-style event held regularly where our researchers talk about the latest research outcomes in plain language. The "Become a Polar Scientist!" is a fun experiment-filled event for elementary and junior high school students to become familiar with polar research.

### National Institute of Polar Research, Polar Science Museum

Our museum has a partnership with many other science and natural history museums throughout Japan. We aim to develop public interests and deeper understanding in polar science and Antarctic observation.

For more details of the museum, see page 32.

### Our partner organizations

Wakkanai Youth's and Children's Science Museum

Rikubetsu Space Science Museum

The Shirase Antarctic Expedition Memorial Museum

Tsukuba Expo Center

Nagoya City Science Museum

Uemura Naomi Memorial Museum

Ehime Prefectural Science Museum

Saga Prefectural Space and Science

Tateyama Caldera Sabo Museum

Nishibori Eizaburo Memorial Explorer Museum

Tamarokuto Science Center

Port of Nagoya Public Aquarium / Fuji Antarctic Museum

WNI WxBunka Foundation

Science Hills KOMATSU

Okhotsk Sea Ice Museum of Hokkaido



National Institute of Polar Research, Polar Science Museum



Become a Polar Scientist!

### "Kyoku (Poles)" and "Pre-Kyoku ("Kyoku" for kids)" magazine

"Kyoku" magazine is written for the public. The friendly contents include our research outcomes, an Antarctic research history manga, and essays.

"Pre-kyoku" is the brother magazine to "Kyoku" and is targeted at elementary and junior high school students. It contains the latest research outcomes with simple and fun contents, so young reader will be fascinated with polar research.



### Open Lecture

With the cooperation of Tachikawa city, NIPR hosts "Polar Science Research Series", a series of open lectures.

### Providing Polar Data and Materials

We provide expedition video footage and other data and materials upon request for events, exhibitions, and to former Antarctic expedition members for their Off Site lectures.

### Off Site Lecture

NIPR Doctors and professors give lectures on polar science and expeditions upon request.

Contact: National Institute of Polar Research, Public Relations

E-mail: kofositu@nipr.ac.jp

### Providing the public with information and topics on "An

Polar Science Museum, National Institute of Polar Research provides information on historical as well as current state-of-the-art research activities and results in an easyto-understand forum. Here, visitors can touch and experience objects from 4.6 billion years ago to present day objects. Brief descriptions on our more popular exhibits are provided below.

## History Heading for Antarctica

In 1910, Nobu Shirase launched his expedition with the aim of reaching the South Pole. Forty-six years later, the first Japanese Antarctic Research Expedition (JARE) left for Antarctica aboard the research ship Soya and landed on Ongul Islands on January 29, 1957. The expedition named the surrounding area as "Syowa Station". This marked the beginning of JARE.



"KD604 Snow Vehicle", employed for Japanese South Pole travel in 1968, and certified as a Mechanical Engineering Heritage machine in 2014

### Atmosphere & Ice

Antarctica is covered with ice sheet made of snow. Buried within this ice is a record of the earth's climate and environment of the distant past.

Man's impact is slight in Antarctica, which makes this area an ideal location to study global environments in the past and present.



Drilling into deep layers of the ice sheet

### Bronze Statues of Sakhalin Dogs

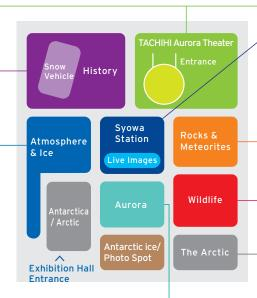
They worked for the First JARE(1956-1958) and remained at Syowa Station.



### **TACHIHI Aurora Theater**

The theater shows full-color images of auroras filmed in Antarctica and the Arctic on a four-meter-diameter domed screen. Experience the wonder of auroras dynamically dancing across the sky for yourself. Experience our new TACHIHI Aurora Theater!





### Exploring the wonders Aurora exploring the wonder of mysterious lights

Why does an aurora glow? Are the auroras in the Antarctic and the Arctic the same? Where can we see auroras? Auroras are not only beautiful, but full of wonder and mystery. Plenty of information about the universe is contained in their colors, shapes and movements.



### tarctic and Arctic Research Today"

### **Syowa Station**

Established in 1957 on East Ongul Island, Syowa Station started with 11 expedition members overwintering in four buildings that were little more than mountain lodges. A half-century later, Syowa Station has become a world-leading

about 70 buildings with internet connections, floor heating, private bedrooms, bathrooms, and flush toilets.



Syowa Station Live Cam

### **Rocks & Meteorites**

Exploring the solar system's 4.6 billion-year history

Meteorites are rocks fallen to earth from outer space. Meteorites can be discovered in Antarctica and many have been collected by JARE. Rocks, unlike meteorites, are formed

here on earth. Studying rocks can tell us how the continents were formed and provide information about environmental changes in the past.



### Exploring life and ecology Wildlife Exploring lite and ecology in extremely low temperatures

Polar marine ecosystems are very rich. In addition to ice algae growing in sea ice, there are krill, fish, birds, and mammals living in Antarctic waters. The environments on

land are much harsher than those in the sea. Plants such as moss and lichen, as well as tardigrada and other microorganisms, live in special habitats where liquid water can be obtained. Let's explore this mysterious life surviving in such harsh environments.



### The Arctic

A four-dimensional digital globe shows changes in the Arctic en-

vironment caused by global warming and other elements of climate change. Visitors can life enjoy video footage from the Ny-Ålesund Station and exhibitions of Arctic fox, Arctic moss, and other life unique to the Arctic region.



There are also exhibits for children such as "Become a Polar Researcher!" as well as "Science Café" and special exhibition and live chat from Antarctic Syowa Station.



Become a Polar Researcher!



Special exhibition



Museum hours: 10:00-17:00 (no entry after 16:30) Closed : Sun/ Mon/ National holidays/

New Year's

Admission : Free

http://www.nipr.ac.jp/science-museum/

# Developing field scientists for the next generation of polar research

#### **Graduate Education**

NIPR accepts students for 5-year full-term and 3-year second-term doctoral courses through the Department of Polar Science in the School of Multidisciplinary Sciences of SOKENDAI (The Graduate University for Advanced Studies.) seventeen students are currently enrolled in the course. The objective of the Department of Polar Science is to identify the primary causes of individual environmental changes within Earth's overall system and the interactions between them. The department fosters researchers who have the ability to carry out a broad range of earth science studies in a flexible and creative way, especially as field scientists.

SOKENDAI was established in October of 1988 as Japan's first national graduate school to exclusively offer doctoral courses. Juxtaposed 5-year doctoral courses were added in 2006. The university currently consists of six schools that receive the assistance of nineteen parent institutes.

### **Special Collaborative Research Fellows**

In accordance with Article 29-1-3 of the National University Corporation Act, the Inter-University Research Institute Corporation accepts graduate students at the request of universities and cooperates with university education.

Every year since 1981, NIPR has accepted graduate students in polar science and related fields as special collaborative research fellows. In 2018, NIPR accepted 10 students.

### **Joint Graduate School**

In 2006, NIPR and Kyushu University entered into the Agreement on Partnership and Cooperation in Education and Research. The two institutes have joined hands in offering graduate education in the field of polar environment studies.



Sampling of zooplankton in the Antarctic Ocean



Collecting rock sample in Brattnipene, Sør Rondane Mountains, Antarctica

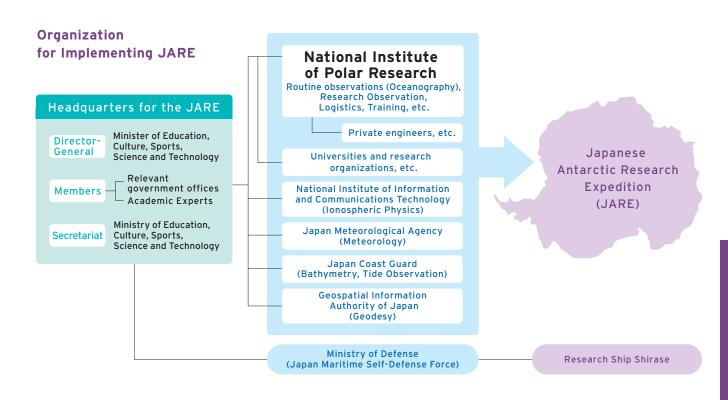
### Organization(As of April 1, 2019)

Director- General		Takuji NAKAMURA
Vice Director- General		Yoshifumi NOGI
		Hiroyuki ENOMOTO
		Satoshi IMURA
Assistant Director-		Hideaki MOTOYAMA
General		Akinori TAKAHASHI
Division for Research and	Space and Upper Atmospheric Sciences Group Leader	Masaki TSUTSUMI
Education	Meteorology and Glaciology Group Leader	Shuji FUJITA
	Geoscience Group Leader	Yoichi MOTOYOSHI
	Bioscience Group Leader	Sakae KUDOH
	Polar Engineering Group Leader	Hideaki MOTOYAMA
Center for Antarctic	Director	Yoshifumi NOGI
Programs	Deputy Director (for Research)	Gen HASHIDA
	Deputy Director (for Business)	Minemasa SUEHIRO
	Manager of Planning Unit	Minemasa SUEHIRO
	Manager of Logistics Unit	Kazuo HIGUCHI
Arctic Environment Research Center	Director	Hiroshi MIYAOKA

Deputy Director	Teruo AOKI
Deputy Director (for Supporting research)	Minemasa SUEHIRO
Manager	Kojiro KAKIMOTO
Director	Tomokazu HOKADA
Director	Kumiko GOTO-AZUMA
Director	Masaki OKADA
Head	Yoichi MOTOYOSHI
Head	Sakae KUDOH
Head	Satoshi IMURA
Head	Hiroyuki ENOMOTO
Head	Sakae KUDOH
Head	Satoshi IMURA
General Manager	Isao OSHIRO
Head of General Affairs Division	Tsuyoshi ABE
Head of Financial Division	Katsuhiro OZAKI
Head of Accounting Division	Yuji TAHARA
Head of Research Promotion Division	Motoki NISHIJIMA
	Deputy Director (for Supporting research)  Manager  Director  Director  Head  Head of General Affairs Division  Head of Financial Division  Head of Research

### **Advisers**

Takao HOSHIAI	Prof. emeritus, NIPR	Zenkichi HIRAYAMA	Prof. emeritus, Nihon University
Atumu OHMURA	Prof. emeritus, Swiss Federal Institute of Technology Zurich	Takeo HIRASAWA	Prof. emeritus, NIPR

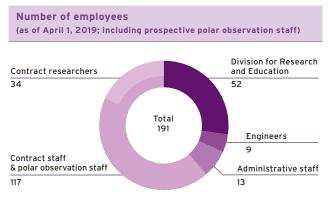


## nrormation

## Research Organization of Information and Systems, National Institute of Polar Research. Administrative Council member. (As of April 1, 2018)

Name	Institution	Title
Shuji AOKI	Center for Atmospheric and Oceanic Studies, Graduate School of Science, Tohoku University	Professor
Toshio TAKEUCHI	Tokyo University of Marine Science and Technology	President
Yoichi FUKUDA	Kyoto University Graduate School of Science and Faculty of Science	Professor
Kazuo SHIOKAWA	Institute for Space-Earth Environmental Research, Nagoya University	Professor
Ken FURUYA	Soka University Graduate School of Enginnering	Professor
Hajime YAMAGUCHI	Department of Ocean Technology, Policy and Environment Graduate School of Frontier Sciences, University of Tokyo	Professor
Mamoru YAMAMOTO	Kyoto University Laboratory of Radar Atmospheric Science	Professor
Atsushi TUDA	The Atmosphere and Ocean Research Institute The University of Tokyo	Professor
Manabu FUKUI	The Institute of Low Temperature Science Hokkaido University	Professor
Yasuhito OSANAI	School of Interdisciplinary Science and Innovation, Kyushu University	Professor
Tetsuo HASEGAWA	National Astronomical Observatory of Japan	Specially Appointed professor
Yoshifumi NOGI	National Institute of Polar Research	Professor / Vice Director-General / Director of Center for Antarctic Programs
Hiroyuki ENOMOTO	National Institute of Polar Research	Professor / Vice Director-General / Head of Intellectual Property Section / Head of Office for Gender Equality
Satoshi IMURA	National Institute of Polar Research	Professor / Vice Director-General / Head of International Affairs and Research Development Office / Head of Office for Gender Equality
Hideaki MOTOYAMA	National Institute of Polar Research	Professor / Assistant Director-General / Dean of School of Multidisciplinary Sciences, SOKENDAI
Hiroshi MIYAOKA	National Institute of Polar Research	Project Professor/Director of Arctic Environmental
Kumiko GOTO-AZUMA	National Institute of Polar Research	Professor / Director of Ice core Research Center
Yoichi MOTOYOSHI	National Institute of Polar Research	Professor / Assistant Director-General / Head of Public Relations Section
Tsuneo ODATE	National Institute of Polar Research	Professor
Teruo AOKI	National Institute of Polar Research	Project Professor
Akira KADOKURA	Research Organization of Information and Systems	Professor / Head of Communications and Computing science Center, Joint Support-centor for Data Science Research

### **Institute Data**





### **Director-General**

Takuji NAKAMURA Upper Atmosphere Physics, Remote-sensing of Earth's Atmosphere

### Division for Research and Education Space and Upper Atmospheric Sciences Group

Professor	Masaki TSUTSUMI	Atmospheric Physics
Professor	Akira KADOKURA	Magnetospheric Physics
Associate Prof.	Akira YUKIMATU	Magnetospheric Physics
Associate Prof.	Masaki OKADA	Plasma Physics
Associate Prof.	Ryuho KATAOKA	Space Physics, Solar Terrestrial Physics
Associate Prof.	Yoshihiro TOMIKAWA	Middle Atmosphere Science
Associate Prof.	Yasunobu OGAWA	Ionospheric Physics
Assistant Prof.	Mitsumu EJIRI	Upper Atmosphere Physics
Assistant Prof.	Takanori NISHIYAMA	Upper Atmosphere Physics
Assistant Prof.	Taishi HASHIMOTO	Instrumentation Engineering
Project Prof.	Shigeru FUJITA	Magnetospheric Physics
Project Associate Prof.	Koji NISHIMURA	Instrumentation Engineering
Project Associate Prof.	Yoshimasa TANAKA	Upper Atmosphere Physics
Project Assistant	Yuki FUTAMURA	Planetary Atmosphere
Project Researcher	Masaru KOGURE	Middle Atmospheric Dynamics

### Division for Research and Education Meteorology and Glaciology Group

Professor	Kumiko GOTO-AZUMA	Glaciology
Professor	Shuji FUJITA	Glaciology, Ice Core Studies, Remote Sensing, Applied Physics
Professor	Hiroyuki ENOMOTO	Glaciology, Climatology, Remote Sensing Engineering
Professor	Hideaki MOTOYAMA	Snow Hydrology, Glaciology
Professor	Shuki USHIO	Polar Oceanography
Professor	Gen HASHIDA	Polar Marine Biogeochemistry
Associate Prof.	Kenji KAWAMURA	Paleoclimatology
Associate Prof.	Takeshi TAMURA	Polar Oceanography
Associate Prof.	Masataka SHIOBARA	Atmospheric Physics
Associate Prof.	Jun INOUE	Polar Meteorology
Assistant Prof.	Naohiko HIRASAWA	Climatology
Assistant Prof.	Teruo FURUKAWA	Glaciology
Assistant Prof.	Daisuke GOTO	Atmospheric Physics
Assistant Prof.	Yutaka TOBO	Atmospheric Physics and Chemistry
Assistant Prof.	Fumio NAKAZAWA	Glaciology
Project Researcher	Haruhiko KASHIWASE	Polar Oceanography, Sea Ice
Project Researcher	Alimasi NUERASIMUGULI	Glaciology

### Naoko NAGATSUKA Glaciology

### Division for Research and Education Geoscience Group

Professor	Yoichi MOTOYOSHI	Geology
Professor	Yoshifumi NOGI	Solid Earth Geophysics
Associate Prof.	Koichiro DOI	Geodesy
Associate Prof.	Keiji MISAWA	Cosmochemistry
Associate Prof.	Tomokazu HOKADA	Geology
Associate Prof.	Hideki MIURA	Quaternary Geology
Associate Prof.	Akira YAMAGUCHI	Meteoritics
Associate Prof.	Yusuke SUGANUMA	Quaternary Geology, Paleomagnetism, Rock magnetism
Associate Prof.	Masaki KANAO	Seismology, Solid Earth Geophysics
Assistant Prof.	Yuichi AOYAMA	Geodesy
Assistant Prof.	Naoya IMAE	Meteoritics
Assistant Prof.	Hiroshi KAIDEN	Mineralogy, Meteoritics
Assistant Prof.	Kenji HORIE	Isotopic Geochemistry
Assistant Prof.	Jun'ichi OKUNO	Geophysics
Assistant Prof.	Masakazu FUJII	Marine Geology and Geophysics, Rock Magnetism
Project Researcher	Mami TAKEHARA	Isotope Geology
Project Researcher	Xiangyu ZHAO	Geophysics (Paleomagnetism)
Project Researcher	Takeshige ISHIWA	Geophysics, Paleoclimatology
Project Researcher	Yuki HANEDA	Paleoceanography, Paleomagnetism

### Division for Research and Education Bioscience Group

Professor	Satoshi IMURA	Plant Ecology
Professor	Sakae KUDOH	Aquatic Ecology
Professor	Tsuneo ODATE	Biological Oceanography
Associate Prof.	Akinori TAKAHASHI	Animal Ecology
Associate Prof.	Yuuki WATANABE	Marine Zoology
Associate Prof.	Masaki UCHIDA	Microbial Ecology
Assistant Prof.	Kunio TAKAHASHI	Marine Ecology
Assistant Prof.	Nobuo KOKUBUN	Marine Ecology
Assistant Prof.	Yukiko TANABE	Plant Eco-physiology, Limnology
Assistant Prof.	Kozue SHIOMI	Animal Behavior
Assistant Prof.	Ryosuke MAKABE	Biological Oceanography, Marine Ecology
Project Researcher	Jean Baptiste Pierre Marie Dominique THIEBOT	Marine Ecology

Project Researcher	Masayoshi SANO	Marine Ecology
Project Researcher	Alexis Prostel WILL	Biology

### Division for Research and Education Polar Engineering Group

Professor	Hideaki MOTOYAMA	Snow Hydrology, Glaciology
Assistant Prof.	Masayuki KIKUCHI	Plasma Physics

Center for Antarctic Programs		
Professor	Shuki USHIO	Polar Oceanography
Professor	Gen HASHIDA	Polar Marine Biogeochemistry
Professor	Yoshifumi NOGI	Solid Earth Geophysics
Professor	Shuji FUJITA	Glaciology, Ice Core Studies, Remote Sensing,Applied Physics
Associate Prof.	Koichiro DOI	Geodesy
Associate Prof.	Hideki MIURA	Quaternary Geology
Associate Prof.	Akira YUKIMATU	Magnetospheric Physics
Associate Prof.	Akinori TAKAHASHI	Animal Ecology
Project Assistant	Yuichi MINAMIHARA	Atmospheric Dynamics, Middle Atmosphere Sciences

	Hiroyuki ENOMOTO	Glaciology, Climatology,
Professor		Remote Sensing Engineering
	Kumiko GOTO-AZUMA	Glaciology
Professor	Satoshi IMURA	Plant Ecology
Associate Prof.	Yasunobu OGAWA	Ionospheric Physics
Associate Prof.	Jun INOUE	Polar Meteorology
Associate Prof.	Masaki UCHIDA	Microbial Ecology
Assistant Prof.	Daisuke GOTO	Atmospheric Physics
Assistant Prof.	Yutaka TOBO	Atmospheric and Environmental Sciences
Assistant Prof.	Taishi HASHIMOTO	Instrumentation Engineering
Project Prof.	Masao FUKASAWA	Oceanography
Project Prof.	Teruo AOKI	Atmospheric and Cryospheric Radiation
Project Prof.	Hiroshi MIYAOKA	Plasma Physics
Project Prof.	Yuji KODAMA	Glaciology
Project Prof.	Yutaka KONDO	Global Atmospheric
Project Prof.	Tetsuo OHATA	Glaciology
Project Prof.	Tetsuo SUEYOSHI	Glaciology, Paleoclimatology
Project Associate Prof.	Hironori YABUKI	Glaciology
Project Associate Prof.	Koji NISHIMURA	Instrumentation Engineering
Project Associate Prof.	Takeshi TERUI	Marine Ecosystem
Project Researcher	Takeshi SUGIMURA	Numerical Fluid Dynamics

Project Researcher	Tomoko KOYAMA	Climatology, Satellite Meteorology
Project Researcher	Masatake E. HORI	Arctic Climate and Meteorology
Project Researcher	Yuki KOMURO	Glaciology

Polar Science Resources Center		
Professor	Satoshi IMURA	Plant Ecology
Associate Prof.	Akinori TAKAHASHI	Animal Ecology
Associate Prof.	Tomokazu HOKADA	Geology
Associate Prof.	Akira YAMAGUCHI	Meteoritics
Assistant Prof.	Naoya IMAE	Meteoritics
Assistant Prof.	Kenji HORIE	Isotopic Geochemistry
Assistant Prof.	Kunio TAKAHASHI	Marine Ecology
Project Prof.	Makoto KIMURA	Environmental Science Meteoritics, Mineralogy
Project Prof.	Kazuyuki SHIRAISHI	Geology

Communications and Computing Science Center		
Associate Prof.	Masaki OKADA	Plasma Physics
Assistant Prof.	Yuichi AOYAMA	Geodesy
Assistant Prof.	Masayuki KIKUCHI	Plasma Physics
Assistant Prof	Nachiko HIRASAWA	Climatology

Ice Core Research Center		
Professor	Kumiko GOTO-AZUMA	Glaciology
Professor	Hideaki MOTOYAMA	Snow Hydrology, Glaciology
Professor	Shuji FUJITA	Glaciology, Ice Core Studies, Remote Sensing, Applied Physics
Associate Prof.	Kenji KAWAMURA	Paleoclimatology
Assistant Prof.	Fumio NAKAZAWA	Glaciology
Project Assistant	Motohiro HIRABAYASHI	Analytical Chemistry

## Professor Yoichi MOTOYOSHI Geology

Library		
Professor	Sakae KUDOH	Aquatic Ecology
Project Prof.	Takashi YAMANOUCHI	Atmospheric Science

International Affairs and Research Development Office		
Project	Satoshi IMURA	Plant Ecology
Professor	Gen HASHIDA	Polar Marine Biogeochemistry
Project Prof.	Yuji KODAMA	Glaciology

URA	Mihoko IIZUKA	Research support, Environmental Microbiology
Project Prof.	Kentaro WATANABE	Marine Ecology
Intellectus	I Proporty Section	

Intellectual Property Section		
Professor	Hiroyuki ENOMOTO	Glaciology, Climatology, Remote Sensing Engineering

Archives Section		
Professor	Sakae KUDOH	Aquatic Ecology
Project Prof.	Takashi YAMANOUCHI	Atmospheric Science

Office for Gender Equality		
Professor	Satoshi IMURA	Plant Ecology
Assistant Prof.	Mitsumu EJIRI	Upper Atmosphere Physics

Visiting St	aff	
Visiting Prof.	Tetsuo IWAMI	Ichthyology, Marine Ecology
Visiting Prof.	Jouta KANDA	Marine Biochemistry
Visiting Prof.	Hiroyuki KONISHI	Precipitation Physics
Visiting Prof.	Takayuki NAKATSUBO	Plant Ecology, Ecosystem Ecolog
Visiting Prof.	Masahiko HAYASHI	Meteorology
Visiting Prof.	Hajime YAMAGUCHI	Naval Architecture and Ocean Engineering
Visiting Prof.	Yutaka WATANUKI	Marine Ecology
Visiting Prof.	Ayako ABE	Paleoclimatology, Climate and Ice Sheet Modeling
Visiting Prof.	Makoto ABO	Laser Remote Sensing
Visiting Prof.	Giichiro OHNO	Antarctic Medical
Visiting Prof.	Dapeng ZHAO	Seismology
Visiting Prof.	Seiji TSUBOI	Seismology
Visiting Prof.	Naomasa NAKAI	Astronomy
Visiting Prof.	Shogo NISHIKAWA	Power and Energy
Visiting Prof.	Takaaki NOGUCHI	Mineralogy, Petrology, Meteoritic
Visiting Prof.	Hitoshi FUJIWARA	Upper Atmosphere Physics
Visiting Prof.	Masayuki YAMAMOTO	Upper Atmosphere Physics, Ionospheric Physics
Visiting Prof.	Shinya OBARA	Energy System, Microgrid, Cold Region Energy
Visiting Prof.	Kaoru SATO	Atmospheric Dynamics, Middle Atmosphere Sciences
Visiting Prof.	Makoto TAGUCHI	Planetary Atmosphere Physic
Visiting Prof.	Naomi HARADA	
Visiting Prof.	Takashi OSONO	Ecology, Biodiversity Science
Visiting Prof.	Hidetoshi SHIBUYA	Paleomagnetism, Planetary Magnetism
Visiting Associate Pr	rof. Shigeru AOKI	Polar Oceanography
Visiting Associate Pi	rof. Toru HIRAWAKE	Satellite Oceanography, Marine Optics

Visiting Associate Prof. Shin-ichiro OYAMA	Upper Atmospheric Physics; Space Physics, Solar Terrestrial Physics
Visiting Associate Prof. Nobuhiko KIZU	Meteorology, Geochemistry
Visiting Associate Prof. Satonori NOZAWA	Upper Atmosphere Physics
Visiting Associate Prof. Makoto KOIKE	Atmospheric Chemistry and Physics
Visiting Associate Prof. Takanobu SAWAGAKI	Physical Geography, Glacial Geology
Visiting Associate Prof. Tomoyuki HOMMA	Diffraction Physics, Physical Metallurgy,Strength in Materials Science,Light Metals
Visiting Associate Prof. Yasunobu MIYOSHI	Middle-Upper Atmosphere Physics, Upper Atmosphere Physics

Joint Support-Center for Data Sceince Research				
Professor Akira KADOKURA Magnetospheric Physics				
Associate Professor Masaki KANAO	Seismology, Solid Earth Geophysics			
Project Associate Pro. Yoshimasa TANAKA	Upper Atmosphere Physics			
Project Associate Pro. Koji NISHIMURA	Instrumentation Engineering			
Project Associate Pro. Hironori YABUKI	Glaciology			

Research	Organization of In	formation and Systems
Professor	Tsuneo ODATE	Biological Oceanography

JSPS Postdoctoral Fellow			
Ikumi OYABU	Glaciology		
Mindaugas MITKUS	Visual Ecology		
Naoto JIMI	Taxonomy, Phylogenetics		
Sakiko ISHINO	Atmospheric Chemistry, Isotope Geochemistry		
Atsushi TAKENOUCHI	Meteoritics		
Bungo NISHIZAWA	Marine ecology		

NIPR Polar Science Museum

### Partnership Agreements

NIPR concludes research agreements and memoranda of understanding with foreign universities and research institutes for the sake of promoting collaboration projects, academic exchange and graduate university education.

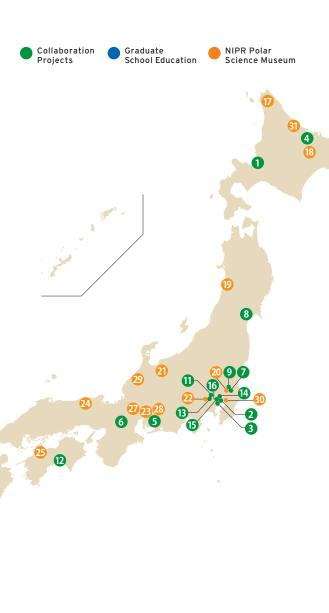


### Domestic partner institutions

1	Collaboration Projects	Institute of Low Temperature Science, Hokkaido University		
2	Collaboration Projects	National Museum of Emerging Science and Innovation (Miraikan)		
3	Collaboration Projects	Tokyo University of Marine Science and Technology		
4	Collaboration Projects	Kitami Institute of Technology		
5	Collaboration Projects	Solar-Terrestrial Environment Laboratory, Nagoya University		
6	Collaboration Projects	Research Institute for Sustainable Humanosphere, Kyoto University		
7	Collaboration Projects	Faculty of Pure and Applied Sciences, Tsukuba University		
8	Collaboration Projects	Graduate School of Science and Faculty of Science, Tohoku University		
9	Collaboration Projects	Japan Aerospace Exploration Agency		
10	Graduate School Education	Kyushu University Graduate School of Integrated Sciences for Global Society		
11	Collaboration Projects	RIKEN Center for Advanced Photonics		
12	Collaboration Projects	Center for advanced Marine Core Research, Kochi Univercity		
13	Collaboration Projects	National Institute of Japanese Literature		
14	Collaboration Projects	Tokyo Zoological Park Society		
15	Collaboration Projects	The University of Electro-Communications		
16	Collaboration Projects	Seikei Gakuen		
17	NIPR Polar Science Museum	Wakkanai Youth's and Children's Science Museum		
18	NIPR Polar Science Museum	Rikubetsu Space Science Museum		
19	NIPR Polar Science Museum	The Shirase Antarctic Expedition Memorial Museum		
20	NIPR Polar Science Museum	Tsukuba Expo Center		
21	NIPR Polar Science Museum	Tateyama CalderaSabo Museum		
22	NIPR Polar Science Museum	Tamarokuto Science Center		
23	NIPR Polar Science Museum	Nagoya City Science Museum		
24	NIPR Polar Science Museum	Uemura Naomi Memorial Museum		
25	NIPR Polar Science Museum	Ehime Prefectural Science Museum 26		
26	NIPR Polar Science Museum	Saga Prefectural Space and Science Museum		
27	NIPR Polar Science Museum	Nishibori Eizaburo Memorial Explorer Museum		
28	NIPR Polar Science Museum	Port of Nagoya Public Aquarium / Fuji Antarctic Museum		
29	NIPR Polar Science Museum	Science Hills Komatsu		
30	NIPR Polar Science Museum	WNI WxBunka Foundation		



Signing ceremony of polar research collaboration agreement with the Polar Research Institute of China, on the occasion of the annual general meeting of the Asian Forum for Polar Sciences (AFoPS) held in Shanghai in September, 2017



Okhotsk Sea Ice Museum of Hokkaido



### •International exchange agreements

1	Argentine	The National Directorate for Antarctica of the Argentine Republic
2	Australia	Australian Antarctic Division
3	Australia	Bureau of Meteorology
4	Australia	Antarctic Climate and Ecosystems Cooperative Research Centre (ACE CRC), University of Tasmania
5	Australia	Geoscience Australia
6	Australia	Macquarie University
7	Australia	The Research School of Earth Sciences, Australian National University
8	Belgium	Vrije Universiteit Brussel
9	Belgium	Université Libre de Bruxelles
10	Belgium	Royal Belgian Institute of Natural Sciences
11	Canada	Canadian High Arctic Research Station
12	Canada	Centre for Northern Studies, Laval University
13	Chile	Chilean Antarctic Institute
14	China	Polar Research Institute of China
15	China	China Research Institute of Radiowave Propagation
16	Czech	University of South Bohemia
17	Denmark	Greenland Institute of Natural Resources
18	Denmark	Niels Bohr Institute, University of Copenhagen
19	Finland	Suomen Akatemia
20	Finland	Finnish Meteorological Institute
21	Finland	University of Helsnki
22	France	Centre national de la recherche scientifique
23	France	Centre national d'études spatiales
24	France	Institut national de l'information géographique et forestière
25	France	Institut Paul-Emile Victor
26	Germany	Alfred Wegener Institute, Helmholtz Centre for Polar and Marine Research
27	Germany	Deutsche Forschungsgemeinschaft

28	Iceland	Science Institute, University of Iceland	
29	India	National Cenre for Polar and Ocean Research, Ministry of Earth Sciences on Cooperation in Polar Research	
30	Italy	Consiglio Nazionale delle Recherche	
31	Korea	Korea Polar Research Institute	
32	Korea	Korea Institute of Construction Technology	
33	Malaysia	Universiti Sains Malaysia	
34	Malaysia	Universiti Kebangsaan Malaysia	
35	Norway	Norwegian Polar Institute	
36	Norway	University Centre in Svalbard	
37	Norway	Norwegian Meteorological Institute	
38	Norway	UiT The Arctic University of Norway	
39	Norway	Norges forskingsråd	
40	Norway	Bjerknes Centre for Climate Research	
41	Norway	Nansen Environmental and Remote Sensing Center	
42	Poland	Institute of Geophysics, Polish Academy of Sciences	
43	Russia	Institute for Biological Problems of Cryolithozone, Russian Academy of Sciences	
44	Russia	The Melnikov Permafrost Institute, Russian Academy of Sciences	
45	Russia	Arctic and Antarctic Research Institute of Roshydromet	
46	Spain	Basque Centre for Climate Change-Klima Aldaketa Ikergai	
47	Sweden	Vetenskapsrådet	
48	Sweden	Swedish Institute of Space Physics	
49	Sweden	University of Stockholm	
50	UK	British Antarctic Survey	
51	UK	Natural Environment Research Council	
52	USA	International Arctic Research Center, University of Alaska	
53	USA	SETI Institute	
		-	

The National Institute of Polar Research established

## September 29, 1973

At 1-9-10 Kaga Itabashi-ward Tokyo



Number of employees 191

Faculty / researcher 86
Administers / engineers 105
(As of April 1, 2019)

SOKENDAI has become base research organization

### April, 1993

Department of Polar Science in the the School of Multidisciplinary Science of the Graduate University for Advanced Studies(SOKENDAI)

Number of enrolled students 18

(As of April 1, 2019)

Number of degree recipients 72



Polar Science Museum

Opened or

July 24, 2010

Total number of the visitors 287,973

(As of July 1, 2019)



Open house of NIPR 2018

It was held on

August 4, 2018

Number of the visitors 2,548



The nineth Polar Science Symposium

Dec 4-Dec 7, 2018

Participants

448 (includes oversea 77 participants [19 countries])



"observation base - Antarctic research Expedition" "Research facility - resource" "Research activities - Achievements" "Funding information" / visit at http://www.nipr.ac.jp/outline/numeral/index.html

April 2019 Relocation of Ny-Alesund NIPR Observatory


### History of the National Institute of Polar Research

		,	
December 1959 May 1961	Japan joined the Antarctic Treaty The Science Council of Japan advised the creation of the "Institute of Polar Research" (tentative) to the government		
(April 1962)	("Polar Department" of the National Science Museum es- tablished)		
(April 1970)	("Polar Department" reor- ganized as "Polar Research Center")	,	
September 29, 1973	The National Institute of Polar Research (NIPR) established		
		,	
April 1993	NIPR became an infrastruc- ture institute of the Graduate University for Advanced Stud- ies (SOKENDAI)		
July 1998	Antarctic Environmental Protection Law became effective	,	
April 2004	NIPR was reorganized as part of Research Organization of Information and Systems (ROIS)		
May 2009	NIPR relocated to new campus in Tachikawa-shi, Tokyo		
August 2009	NIPR "Open house" launched		
July 2010	NIPR Polar Science Museum opened		
September 2013	40th anniversary of the NI- PR		
February 2014	Over 100,000 visitors recorded at Polar Science Museum		
July 2017	Over 200,000 visitors recorded at Polar Science Museum		

	11:-4	Annakia Funadikiana	11:-4	Anatin Danasantana
.0	January 1912	tarctic Expeditions  Nobu Shirase Antarctic Ex-	HISTORY OF	Arctic Researchers
1970	January 1912	pedition team reached lat. 80°		
\$ \text{\$ \exittrighta}} \$ \text{\$ \text{\$ \text{\$ \text{\$ \text{\$ \	November 1956	First Antarctic expedition team departed upon the		
497	January 1957	icebreaker ship "Soya" "Syowa Station" established		
0	February 1962	"Syowa Station" closed tem- porarily		
290	November 1965 January 1966 February 1969	Research vessel "Fuji" launched "Syowa Station" reopened Round-trip to the South Pole		
	•	achieved First Antarctic meteorite		
AO	February 1970 June 1970	discovered Observation by rocket "Mizuho Station" (obser-		
9	October 1979	vation base) established Large number of Antarctic meteorites collected		
0	October 1982 November 1983	"Ozone hole" observed Research vessel "Shirase"		
190	March 1985	launched "Asuka Station"estab- lished		
	February 1989	Multifunctional antenna installed	June 1990	Arctic Environment Research Center established
	February 1995	"Dome Fuji Station" estab- lished	January 1991	Ny-Ålesund Research Sta- tion established
00	December 1996	Ice cove drilled to a depth of 2,503 m		Joins International Arctic Science Committee (IASC)
29)	January 1999	Large number of Antarctic meteorites collected	April 1996	Joins European Incoherent Scatter Scientific
	January 2001	Large number of Antarctic meteorites collected	March 1998	Association (EISCAT) Japanese-German air-
00		Specialized ship was added for South Pacific expedition Intelsat satellite commu-	April 2004	borne Arctic expedition Arctic Environment Re- search Center reorganized
V	January 2005	nication system activated Aircraft observation base		search center reorganized
		established on the conti- nent of Antarctica	April 2008	North Greenland Eemian
	2006-2007	50th anniversary of Ant- arctic research project		Ice Drilling (NEEM) began
	January 2007	Ice cove drilled to a depth of 3,035 m		
		New "Shirase" launched		
0,	2010	Tokyo University of Marine Science and Technology's training ship "Umitaka-Maru" joined Antarctic research	July 2011	GRENE - Arctic Project started (finished on March 2016)
20/	February 2010	project Over 17,000 Antarctic meteorites collected	April 2015	Arctic Environment Re- search Center reorganized to enhance international
	March 2011	"PANSY" large-scale at- mospheric radar began		collaboration "Arctic Science Summit
	August 2014	recording data Snow Vehicles Type-KD60 certified as Mechanical En- gineering Heritage	September 2015	Week" was held in Toyama  ArCS (Arctic Challenge for Sustainability) Project- started
	2016	Japanese Antarctic Re- search Project Phase IX started	April 2016	J-ARCNet started
	January 2017	60th anniversary of "Syowa Station"	September 2016	25th anniversary of Ny-Ålesund Research Station

### Arctic

The North Pole refers to a point at 90 degrees north, and the region above 66.5 degrees north latitude is called the Arctic Region. There is no land at the North Pole. The Arctic Ocean and marginal sea area is surrounded by the Eurasian, North American continents and Greenland. The Arctic region covers an area of about 12 million km². Within the Arctic Circle, there are multiple inhabited settlements. The region has more vegetation than Antarctica. The Arctic is easily affected by global warming.





Date of issue: July 31, 2019

Editing/Publication: Inter-University Research Institute Corporation

Research Organization of Information and Systems

National Institute of Polar Research

10-3 Midori-cho, Tachikawa-shi, Tokyo 190-8518, Japan

Telephone: +81-42-512-0655 Facsimile: +81-42-528-3105

http://www.nipr.ac.jp E-mail: kofositu@nipr.ac.jp

Front cover photo: Masahiro ISHIKAWA



Antarctica is an isolated continent surrounded by the Antarctic Ocean. Instead of melting, snow which falls in the Antarctica becomes compressed ice covering the continent. The Antarctic ice cap, a massive sheet of ice, has an average thickness of approximately 1937m. Combined, the continent and ice shelves are approximately 37 times that of Japan. Located far from civilization, Antarctica functions as both an environmental monitoring center that allows us to assess the impact of human activity on the planet, and a time capsule that gives us a glimpse into the global environment of the past.